

Harborough District Council

Council Tax Guide 2025-26

Contents

Welcome3
Your council tax explained4
Financial information4
Where your money goes5
Council tax valuation bands6
Council Tax Support Scheme7
How to pay7
Discounts9
Exemptions11
Special expenses and local parish precepts12
Local parish precepts13
Flood defence14

This leaflet is available in large print electronically as a PDF at www.harborough.gov.uk/counciltax

If you would like this leaflet in another language, or if you require the services of an interpreter, please contact us.

Email: customer.services@harborough.gov.uk

Keep up to date with all the latest news from Harborough District Council:

Newsletter:

www.harborough.gov.uk/harborough-news

Website: www.harborough.gov.uk

Twitter: @harboroughdc

Welcome to the Harborough District Council Tax Guide

Harborough District Council is responsible for collecting council tax in the district, which is then distributed to authorities providing public services in the district:

- Leicestershire County Council
- Leicestershire Police and Crime Commissioner
- Leicestershire Fire Authority
- Harborough District Council
- Parish and town councils

Please read on to find out about the different ways to pay your council tax, discounts and exemptions, and support schemes.



Your council tax explained

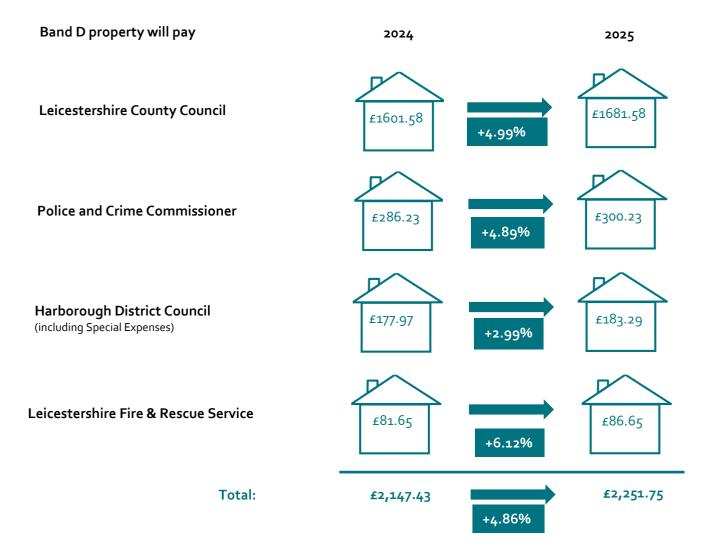
Council tax is a local tax used to fund local services. Council tax contributes to Council, police and fire services, together with income from Government grants and other charges.

Owner-occupiers usually have to pay their council tax bill. In rented homes, the tenants have to pay. In the case of the majority of empty homes, the owner has to pay. The owners of the following properties also pay council tax:

- Residential care homes, nursing homes and hostels
- Those occupied by:
 - a) A minister of religion or a religious community
 - b) More than one household
 - c) Resident staff or asylum seekers.

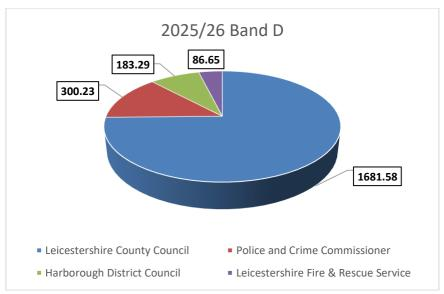
Harborough District Council receives less than 10% of the total council tax. The rest contributes to services provided by the county council, the police and crime commissioner, the fire authority, and parish/town councils.

Financial information



Where your money goes

In 2025/26, a Band D property will pay £2,246.75 in council tax (including special expenses). The four main authorities receive the amounts show below. Visit each authority's website for more details on how this income contributes to public services





Leicestershire County Council

www.leicestershire.gov.uk/counciltax

www.leics.pcc.police.uk/counciltax



LEICESTERSHIRE
FIRE and RESCUE SERVICE

www.harborough.gov.uk/counciltax

www.leicestershire-fire.gov.uk

Council tax valuation bands

The Valuation Office Agency (not local councils) puts every property into one of eight **valuation bands**, labelled **A** to **H**. Further details are available on the Valuation Office Agency website at www.voa.gov.uk.



Band	Range of values at 1 April 1991	Proportion of Band D tax payable
А	Up to and including £40,000	6/9
В	£40,001 to £52,000	7/9
С	£52,001 to £68,000	8/9
D	£68,001 to £88,000	9/9
Е	£88,001 to £120,000	11/9
F	£120,001 to £160,000	13/9
G	£160,001 to £320,000	15/9
Н	More than £320,000	18/9

Council tax appeals

If you do not agree with the band for your home and wish to make an appeal, please contact the Valuation Office on 03000 501501 or go to the Valuation Office website: www.voa.gov.uk

Other appeals

If you wish to appeal against any other matter regarding your council tax, please do so in writing to the Council Tax Team. You can email the team at counciltax@harborough.gov.uk or write to us at:

F.A.O. Council Tax Team, The Leicestershire Partnership, PO Box 10004, Hinckley, Leicestershire, LE10 9EJ.

You should continue to pay your original council tax demand notice whilst your appeal is outstanding. In the event of an overpayment, the credit will be offset against any outstanding balance and the remainder refunded to you.

Council Tax Support Scheme

From April 2013, **Council Tax Benefit** was replaced by a local **Council Tax Support Scheme**.

The Government reduced the amount of money local councils received to provide full discounts on Council Tax for working age people.

Everyone under state pension age must pay some council tax.

In 2025/26, working age people (in receipt of maximum Council Tax Support) have to pay 15% of their council tax charge.

It is important that you contact us as soon as you receive your council tax demand notice if you need help and advice on how to pay your charge.

People of pensionable age who were in receipt of council tax benefit are protected from these changes. You will continue to receive the same level of support that you would have done under the council tax benefit rules.

Important note:

If your circumstances change you should report this to the council within a month of the change occurring. Failure to do this will be dealt with as an act of fraud. You can ring us on o1858 828282, email: benefits@harborough.gov.uk or write to us at: F.A.O. Benefits Team, The Leicestershire Partnership, PO Box 10004, Hinckley, Leicestershire, LE10 9EJ.

How to pay

Paying council tax over 12 months

Council tax instalments can now be spread over 12 months instead of 10. Following your request, the number of payments will be dependent on the number of months remaining in the financial year. Your written request for 12 monthly instalments will automatically apply to the next financial year. If you would prefer to revert back to paying over ten months, please notify us in writing and we will amend our records.

If you would like to pay your council tax over 12 months, please email your request detailing your name, full address and council tax reference number (shown on your notice) to counciltax@harborough.gov.uk or write to us at F.A.O. Council Tax Team, The Leicestershire Partnership, PO Box 10004, Hinckley, Leicestershire, LE10 9EJ. Alternatively, please call Customer Services on 01858 828282.

Pay your council tax or business rates by Direct Debit

Direct debit is simple, convenient and secure.

You only need to set up a direct debit for council tax or business rates once. There is no need to cancel it at the end of the financial year.

Your payments will be collected automatically from your bank account on the dates shown on your demand notice.



Protected by the direct debit guarantee

After your final 2024/25 instalment has been collected, no further payments will be taken until the 2025/26 financial year starts and the first instalment becomes due in April 2025.

Set up a Direct Debit online by going to www.harborough.gov.uk/council-tax-pay

Alternatively, call us on o1858 828282. Please have your bank account details and reference number to hand to allow us to set this up over the telephone.

78% of council tax Payers Pay by direct debit

Are you struggling financially? We are here to help


Please do not hesitate to contact us if you are having difficulty paying your council tax or business rates instalments.

We can help you by:

- Referring you to a money advisor at Citizens Advice
- Referring you to our Benefits Team
- Agreeing an alternative payment arrangement with you
- Giving you advice about discounts, exemptions and reliefs.

Don't wait until you have lost your right to pay by instalments. We will be able to help if you contact us at an early stage, before any recovery action is taken.

You can call us on o1858 828282 or email counciltax@harborough.gov.uk



Discounts

Council tax assumes there are at least two adults living in the home. If you live on your own, you are entitled to 25% discount.

If the property is a second home, or is a house that is unoccupied but furnished, there is no discount in the charge.

If an adult within the household falls into one of the following categories then a discount may apply:

- Full time students, student nurses, apprentices, youth training trainees and foreign language assistants
- •18/19 year olds who are at or have just left school or college
- Patients resident in hospital or being looked after in care homes
- Severely mentally impaired people
- •People in hostels or night shelters
- •Low paid care workers usually employed by charities
- •People caring for a person with a disability who is NOT a partner or child under 18 years old
- Members of religious communities such as monks or nuns
- People in detention (except for non-payment of council tax or a fine)
- Members of visiting forces, certain international and defence organisations.

Temporary absences owing to holiday or work will not normally result in discount entitlement.

Annexe discount – From 1 April 2014 annexes meeting certain criteria are entitled to a 50% discount. To qualify for a discount the annexe must be occupied by a relative of the person who is liable to pay council tax on the main home. If it is unoccupied the annexe must be being used as part of the main home. Please contact us for more details. If you wish to apply, we will send you an application form.

Long term empty properties which are both unoccupied and unfurnished will be liable to a premium

If a property has been empty and unfurnished:

- between one and five years a 100% premium will be added to the charge so you will pay twice the standard charge
- between five and ten years a 200% premium will be added to the charge so you will pay three times the standard charge
- over ten years a 300% premium will be added to the charge, which will mean that you will pay four times the standard charge.

Exceptions to the premium

There are various classes of properties that are exempt from the premium, some for a limited time of up to one year (from when they first became empty) and includes those being actively marketed for sale/ rent or those undergoing major repair. For a complete list of exemptions and further information please visit our website.

Disabled people

A property band reduction in the charge may be applicable if you, or someone who lives with you, is disabled and uses a wheelchair within the property or requires a room to meet their needs or requires an extra bathroom / kitchen. Please contact the Council Tax Team if you wish to apply.

Cyber Crime



If you are worried that you have been scammed, defrauded or have experienced cyber-crime, Action Fraud is the UK's national reporting centre for fraud and cybercrime where you should report fraud. You can also find information on their site about free cybercrime protection and prevention advice. www.actionfraud.police.uk

Exemptions

Some properties may be exempt from council tax and the following is a broad description.

Class	Unoccupied properties	Entitlement
В	Owned by a charity	Up to 6 months
D	Left empty by someone who has gone to prison	No charge
Е	Previously occupied by a person in permanent residential care	No charge
F	Waiting for probate or letters of administration to be granted	Up to 6 months after probate is granted
G	Empty because occupation is forbidden by law	No charge
Н	Waiting to be occupied by a minister of religion	No charge
1	Left empty by someone who has moved to receive personal care by reason of old age, disablement or illness	No charge
J	Left empty by someone who has moved to provide personal care to another person	No charge
K	Owned by a student and last occupied by a student	No charge
L	Subject to a Repossession Order	No charge
Q	The responsibility of a bankrupt's trustee	No charge
R	A site for a caravan, mobile home or mooring	No charge
Т	'Granny annexes' or similar type of property	No charge
Class	Occupied properties	
M/N	All the residents are students	
0	Used for UK armed forces accommodation	
Р	At least one liable person is a member of a visiting force	
S	All residents are less than 18 years old	
U	All residents are severely mentally impaired	
V	At least one liable person is a foreign diplomat	
W	It is annexed to a family home and occupied by that family's elderly or disable	ed relatives

If you think you may be entitled to a discount or an exemption, please contact the Council Tax Team on o1858 828282.

If you receive a discount / exemption, then you must tell the Council Tax Team within 21 days of any change of circumstances which affects your entitlement. Failure to do so may lead to a penalty charge.

Special expenses and local parish precepts

Special expenses

Special Expenses are services provided by Harborough District Council, which are provided by Parishes and Town Councils elsewhere in the District. These become Special Expenses of the District Council and are only charged to the council tax payers in that area.

Special Expenses are paid to the District Council for; cemetery provision, allotment provision, Harborough in Bloom, Harborough Town Centre Support (including specified events), parks and recreation grounds, memorial gardens, bus shelters and space considered to be the public realm.

The table below shows where the Special Expenses are charged and how those charges are calculated.

Special Expenses - Redistribution by Parish Area							
Area within the District	Basic amount of HDC council tax before	Redistribution of Special Expense			Parish element	Basic amount of Council Tax by	Reconciliation of HDC council tax after special
	special expense	Total special	Redistributed	Net special		Parish	expense amount
	redistribution	expense amount	special expense by	expenses		(1)	
		in HDC budget to	parish area	adjustment			
	a	be redistributed b		d	e	f	
			·	(b+c)		(a+d+e)	a-b
	£	£	£	£	£	£	£
Blaston	183.29	(18.78)	16.09	(2.69)	0.00	180.60	164.51
Foxton	183.29	(18.78)	11.62	(7.16)	61.80	237.93	164.51
Great Bowden	183.29	(18.78)	11.76	(7.02)	62.81	239.08	164.51
Great Easton	183.29	(18.78)	17.86	(0.92)	37.40	219.77	164.51
Lutterworth	183.29	(18.78)	13.19	(5.59)	130.30	308.00	164.51
Market Harborough	183.29	(18.78)	59.35	40.57	0.00	223.86	164.51
Saddington	183.29	(18.78)	42.09	23.31	24.15	230.75	164.51
Thumby & Bushby	183.29	(18.78)	26.22	7.44	55.45	246.18	164.51
Broughton Astley	183.29	(18.78)	6.19	(12.59)	116.60	287.30	164.51
Fleckney	183.29	(18.78)	0.71	(18.07)	192.56	357.78	164.51
Great Glen	183.29	(18.78)	1.91	(16.87)	134.38	300.80	164.51
Scraptoft	183.29	(18.78)	9.38	(9.40)	115.36	289.25	164.51
NB.							
(1) agrees to Appendix 9: Council Tax Resolution.							
	(2) Total Special Expenses 2025/26 743,192						
Council Tax Base, whole district		39,576.4					
Special Expense		18.78					
(3) HDC 2025/26 Band	D Council Tax after Specia	I Expense		164.51			
HDC 2024/25 Band D Council Tax after Special Expense				161.37			
Increase (mainly du	Increase (mainly due to increase in the core contract charge) 3.14 1.95%						

In areas where there are parish or town councils, a portion of your council tax is given to them to provide certain services, such as grass cutting and cemeteries. The following information gives you the financial details for the majority of our parish and town councils. Where there is no parish or town council, the District Council may take on some services. These are called Special Expenses - see table above for more information.

Note: Of the 91 Parish Councils and Parish Meetings in Harborough District, 30 of those did not levy a precept.

Local parish precepts

\$\frac{\frac	larish Iarket Harborough Illexton rnesby shby Magna shby Parva Illesdon itteswell with Bittesby laston ringhurst roughton Astley runtingthorpe urton Overy artton Curlieu catthorpe laybrooke Magna laybrooke Parva cold Newton cotesbach cranoe rrayton sunton Bassett ast Langton ast Norton leckney oxton risby rolesworth saulby silmorton slooston	2025/26 Precept £ 0 1,230 16,750 11,350 6,690 20,490 36,575 0 2,175 400,712 6,700 16,105 0 0 12,368 5,721 0 4,028 0 3,130 16,973 10,759 0 369,000 14,881 0 5,000 0 48,890	2025/26 Tax Base £ 9,952.9 37.6 176.9 169.1 120.8 445.5 244.4 33.4 24.3 3,436.7 175.9 157.7 20.9 88.9 262.2 88.1 24.6 106.5 18.0 82.8 318.3 201.1 48.1 1,916.3 240.8	2025/26 Effect on a Band D £ 0.00 32.71 94.69 67.12 55.38 45.99 149.65 0.00 89.51 116.60 38.09 102.12 0.00 47.17 64.94 0.00 37.82 0.00 37.80 53.32 53.50 0.00 192.56
0 M 1,225 AI 15,950 AI 10,815 AI 13,380 AI 17,995 BI 30,943 BI 0 BI 2,125 BI 392,855 BI 5,700 BI 15,380 BI 0 C 0 C 12,008 C 12,008 C 5,554 C 0 C 3,911 C 0 C 3,911 C 0 C 3,916 D 10,225 EI 0 EI 11,036 FI 10,225 EI 0 EI 11,036 FI 0 C 3,910 G 3,910 G 12,449 G 255,000 G 39,500 G 12,849 G 255,000 G 30,500 H 500	Illexton rnesby shby Magna shby Parva Illesdon itteswell with Bittesby laston ringhurst roughton Astley runtingthorpe urton Overy carlton Curlieu carlton Curlieu carlton Parva cold Newton cotesbach cranoe rayton punton Bassett ast Langton ast Norton leckney oxton risby rolesworth caulby sillmorton coldoston coddby creat Bowden creat Easton	0 1,230 16,750 11,350 6,690 20,490 36,575 0 2,175 400,712 6,700 16,105 0 12,368 5,721 0 4,028 0 3,130 16,973 10,759 0 369,000 14,881 0 5,000 48,890	9,952.9 37.6 176.9 169.1 120.8 445.5 244.4 33.4 24.3 3,436.7 175.9 157.7 20.9 88.9 262.2 88.1 24.6 106.5 18.0 82.8 318.3 201.1 48.1 1,916.3	0.00 32.71 94.69 67.12 55.38 45.99 149.65 0.00 89.51 116.60 38.09 102.12 0.00 0.00 47.17 64.94 0.00 37.80 37.80 53.32 53.50 0.00
1,225 A 15,950 A 15,950 A 10,815 A 13,380 A 17,995 B 30,943 B 30,943 B 30,943 B 392,855 B 5,700 B 15,380 B 0 C 0 C 12,008 C 5,554 C 0 C 3,911 C 0 C 11,249 C 0 C 12,849 C 12,849 C 12,849 C 12,849 C 12,849 C 14,750 C 15,000 C 12,849 C 15,000 C 12,849 C 15,000 C 12,849 C 15,000 C 15,000 C 16,258 K 170,577 K 190,212 K 16,258 K 10 C C 15,139 C 10 C C 11,1360 C	Illexton rnesby shby Magna shby Parva Illesdon itteswell with Bittesby laston ringhurst roughton Astley runtingthorpe urton Overy carlton Curlieu carlton Curlieu carlton Parva cold Newton cotesbach cranoe rayton punton Bassett ast Langton ast Norton leckney oxton risby rolesworth caulby sillmorton coldoston coddby creat Bowden creat Easton	1,230 16,750 11,350 6,690 20,490 36,575 0 2,175 400,712 6,700 16,105 0 12,368 5,721 0 4,028 0 3,130 16,973 10,759 0 369,000 14,881 0 5,000 48,890	37.6 176.9 169.1 120.8 445.5 244.4 24.3 33.4 24.3 3,436.7 175.9 157.7 20.9 88.9 262.2 88.1 24.6 106.5 18.0 82.8 318.3 201.1 48.1 1,916.3 240.8	32.71 94.69 67.12 55.38 45.99 149.65 0.00 89.51 116.60 38.09 102.12 0.00 0.00 47.17 64.94 0.00 37.82 0.00 37.82 53.32 53.50 0.00
15,950 A 10,815 A 10,815 A 13,380 A 17,995 B 30,943 B 0 B 2,125 B 392,855 B 5,700 B 15,380 B 0 C 12,008 C 12,008 C 3,911 C 3,911 C 3,911 C 10,225 E 0 E 192,690 F 11,036 F 0 F 5,000 F 5,000 F 5,000 F 12,849 G 255,000 G 39,500 G 39,500 H 11,036 F 11,241 H 74,500 H 16,241 H 74,500 H 16,233 III 4,720 K 170,577 K 90,212 K 170,577 K 90,212 K 170,577	rnesby shby Magna shby Magna shby Parva illesdon ilteswell with Bittesby laston ringhurst roughton Astley runtingthorpe urton Overy artton Curlieu atthorpe laybrooke Magna laybrooke Parva fold Newton cotesbach france brayton unton Bassett ast Langton ast Norton leckney oxton risby rolesworth faulby sillmorton licoston foreat Bowden freat Easton	16,750 11,350 6,690 20,490 36,575 0 2,175 400,712 6,700 16,105 0 12,368 5,721 0 4,028 0 3,130 16,973 10,759 0 369,000 14,881 0 5,000 48,890	176.9 169.1 120.8 445.5 244.4 33.4 24.3 3,436.7 175.9 157.7 20.9 88.9 262.2 88.1 24.6 106.5 18.0 82.8 318.3 201.1 48.1 1,916.3	94.69 67.12 55.38 45.99 149.65 0.00 89.51 116.60 38.09 102.12 0.00 47.17 64.94 0.00 37.82 0.00 37.82 53.32
10,815 A 13,380 A 13,380 A 17,995 B 30,943 B 0 B 30,943 B 0 C 30,943 B 15,380 B 15,380 B 15,380 B 15,380 B 15,380 C 0 C 12,008 C 3,911 C 3,911 C 0 C 11,025 E 0 C 11,036 F 0 C 11,036 F 0 C 0 C 39,500 F 0 C 39,500 G 12,849 G 255,000 G 39,500 G 12,849 G 255,000 G 12,849 G 255,000 G 12,849 G 255,000 G 12,849 G 255,000 G 17,0570 C 16,233 III 16,241 H 74,500 H 16,258 K 170,577 K 190,212 K 170,577 K	shby Parva illesdon ilteswell with Bittesby laston ringhurst roughton Astley runtingthorpe urton Overy cartton Curlieu cartton Curlieu catthorpe laybrooke Magna claybrooke Parva clold Newton cotesbach cranoe rayton punton Bassett ast Langton ast Norton leckney oxton risby rolesworth caulby climorton clooston coddby creat Bowden creat Easton	11,350 6,690 20,490 36,575 0 2,175 400,712 6,700 16,105 0 12,368 5,721 0 4,028 0 3,130 16,973 10,759 0 369,000 14,881 0 5,000 48,890	169.1 120.8 445.5 244.4 33.4 24.3 3,436.7 175.9 157.7 20.9 88.9 262.2 88.1 24.6 106.5 18.0 82.8 318.3 201.1 48.1 1,916.3 240.8	67.12 55.38 45.99 149.65 0.00 89.51 116.60 38.09 102.12 0.00 47.17 64.94 0.00 37.82 0.00 37.82 53.32 53.50 0.00
17,995 Bi 30,943 Bi 0 Bi 30,943 Bi 0 City 392,855 Bi 5,700 Bi 15,380 Bi 15,380 Bi 15,380 Bi 15,380 Bi 16,355 City 3,911 City 3,911 City 3,980 Di 16,165 Di 10,225 Ei 0 Ei 192,690 Fi 11,036 Fi 5,000 Fi 5,000 Fi 5,000 Fi 5,000 Fi 5,000 Gi 39,500 Gi 30,500 Hi 40,750 Gi	illesdon itteswell with Bittesby laston ringhurst roughton Astley runtingthorpe urton Overy artton Curlieu atthorpe laybrooke Magna laybrooke Parva cold Newton cotesbach trance brayton unton Bassett ast Langton ast Norton leckney oxton risby rolesworth aulby folloston coddby reat Bowden foreat Easton	20,490 36,575 0 2,175 400,712 6,700 16,105 0 12,368 5,721 0 4,028 0 3,130 16,973 10,759 0 369,000 14,881 0 5,000 48,890	445.5 244.4 33.4 24.3 3,436.7 175.9 157.7 20.9 88.9 262.2 88.1 24.6 106.5 18.0 82.8 318.3 201.1 48.1 1,916.3 240.8	45.99 149.65 0.00 89.51 116.60 38.09 102.12 0.00 47.17 64.94 0.00 37.82 0.00 37.82 53.32 53.50 0.00
30,943 Bi	itteswell with Bittesby laston ringhurst roughton Astley runtingthorpe urton Overy lartton Curtieu latthorpe laybrooke Magna laybrooke Parva loid Newton lotesbach loranoe last Langton ast Norton leckney oxton risby rolesworth laulby silmorton looston loo	36,575 0 0 2,175 400,712 6,700 16,105 0 0 12,368 5,721 0 4,028 0 3,130 16,973 10,759 0 369,000 14,881 0 5,000 48,890	244.4 33.4 24.3 3,436.7 175.9 157.7 20.9 88.9 262.2 88.1 24.6 106.5 18.0 82.8 318.3 201.1 48.1 1,916.3 240.8	149.65 0.00 89.51 116.60 38.09 102.12 0.00 0.00 47.17 64.94 0.00 37.82 0.00 37.82 53.32 53.50 0.00
392,855 Bi 392,855 Bi 392,855 Bi 5,700 Bi 15,380 Bi 0 C 0 C 12,008 C 3,911 C 3,931 C 3,931 C 3,080 D 16,165 D 10,225 Ei 192,690 Fi 11,036 Fi 5,000 Fi 5,000 Fi 3,950 G 39,500 G 39,500 G 39,500 G 30,500 H 500 G 60 G	laston ringhurst rroughton Astley runtingthorpe urton Overy cartton Curlieu catthorpe laybrooke Magna claybrooke Parva cloid Newton cotesbach cranoe rrayton bunton Bassett ast Langton ast Norton leckney oxton risby rolesworth caulby climorton clicoston coddby creat Bowden creat Easton	0 2,175 400,712 6,700 16,105 0 0 12,368 5,721 0 4,028 0 3,130 16,973 10,759 0 369,000 14,881 0 5,000 0	33.4 24.3 3,436.7 175.9 157.7 20.9 88.9 262.2 88.1 24.6 106.5 18.0 82.8 318.3 201.1 48.1 1,916.3	0.00 89.51 116.60 38.09 102.12 0.00 0.00 47.17 64.94 0.00 37.82 0.00 37.82 53.32 53.50 0.00
392,855 Bi 5,700 Bi 15,380 Bi 15,380 Ci 0 Ci 12,008 Ci 15,554 Ci 0 Ci 3,911 Ci 3,911 Ci 3,912 Ci 3,913 Ci 10,225 Ei 0 Ei 192,690 Fi 11,036 Fi 0 Fi 5,000 Fi 5,000 Fi 39,500 Gi 39,500 Gi 39,500 Gi 39,500 Gi 39,500 Gi 30,500 Hi 43,647 Hi 16,241 Hi 74,503 Hi 75,577 Ki 790,212 Ki 16,258 Ki 0 Ki 15,139 Li 15,139 Li 2,000 Li 0 L	roughton Astley runtingthorpe urton Overy carlton Curlieu catthorpe claybrooke Magna claybrooke Parva cold Newton cotesbach crance rayton unton Bassett ast Langton ast Norton leckney oxton risby rolesworth caulby clioston codby creat Bowden creat Easton	400,712 6,700 16,105 0 0 12,368 5,721 0 4,028 0 3,130 16,973 10,759 0 369,000 14,881 0 5,000 48,890	3,436.7 175.9 157.7 20.9 88.9 262.2 88.1 24.6 106.5 18.0 82.8 318.3 201.1 48.1 1,916.3 240.8	116.60 38.09 102.12 0.00 0.00 47.17 64.94 0.00 37.82 0.00 37.80 53.32 53.50 0.00
5,700 B 15,380 Bi 15,380 Bi 0 C 0 C 0 C 12,008 C 5,554 C 0 G 3,911 C 3,911 C 3,080 D 16,165 D 10,225 E 192,690 Fi 11,036 Fi 5,000 Fi 5,000 Fi 6 G 39,500 G 39,500 G 39,500 G 12,849 G 255,000 G 30,500 H 500 H 6,233 III 6,241 H 74,500 H 6,233 III 6,241 H 74,500 H 6,233 III 6,241 H 74,500 H 6,233 III 6,258 Ki 0 Ki 0 Ki 0 L 15,139 Le 15,139 Le 2,000 Li 0 Le	runtingthorpe urton Overy aartton Curvieu aatthorpe laybrooke Magna laybrooke Parva sold Newton otesbach cranoe rrayton bunton Bassett aast Langton ast Norton leckney oxton risby rolesworth aulby sollmorton soldby freat Bowden oreat Easton	6,700 16,105 0 0 12,368 5,721 0 4,028 0 3,130 16,973 10,759 0 369,000 14,881 0 5,000 48,890	175.9 157.7 20.9 88.9 262.2 88.1 24.6 106.5 18.0 82.8 318.3 201.1 48.1 1,916.3 240.8	38.09 102.12 0.00 0.00 47.17 64.94 0.00 37.82 0.00 37.80 53.32 53.50
15,380 B 0 C 0 C 0 C 12,008 C 5,554 C 0 C 3,911 C 0 C 3,911 C 3,980 D 16,165 D 10,225 E 0 E 192,690 F 11,036 F 11,036 F 0 F 5,000 G 39,500 G 39,500 G 12,849 G 255,000 G 39,500 H 43,647 H 16,241 H 74,500 H 6,233 III 4,720 K 170,577 K 90,212 K 16,258 K 0 K 0 C 12,860 C 12,860 C 12,860 C 12,860 C 13,860 C 14,860 C 15,000 C	cartton Overy carlton Curlieu cartton Curlieu catthorpe Caybrooke Magna Claybrooke Parva cold Newton Cotesbach cranoe crayton cunton Bassett ast Langton ast Norton cleckney oxton risby rolesworth caulby colloston codby creat Bowden creat Easton	16,105 0 0 12,368 5,721 0 4,028 0 3,130 16,973 10,759 0 369,000 14,881 0 5,000 48,890	157.7 20.9 88.9 262.2 88.1 24.6 106.5 18.0 82.8 318.3 201.1 48.1 1,916.3 240.8	102.12 0.00 0.00 47.17 64.94 0.00 37.82 0.00 37.80 53.32 53.50 0.00
12.08 C	carlton Curlieu carlthorpe claybrooke Magna claybrooke Parva cold Newton cotesbach cranoe brayton cunton Bassett ast Langton ast Norton leckney coxton risby rolesworth caulby climorton clooston coadby creat Bowden carltorpe	0 0 0 12,368 5,721 0 4,028 0 3,130 16,973 10,759 0 369,000 14,881 0 5,000 48,890	20.9 88.9 262.2 88.1 24.6 106.5 18.0 82.8 318.3 201.1 48.1 1,916.3 240.8	0.00 0.00 47.17 64.94 0.00 37.82 0.00 37.80 53.32 53.50
12,008 C 5,554 C 0 C 3,911 C 0 C 3,911 C 0 C 3,980 D 16,165 D 10,225 E 0 E 192,690 F 11,036 F 11,036 F 0 F 5,000 G 46,750 G 500 G 39,500 G 12,849 G 255,000 G 39,500 H 43,647 H 16,241 H 74,500 H 6,233 III 4,720 K 170,577 K 90,212 K 16,258 K 0 K 0 C 15,139 L 2,000 L 15,139 L 2,000 L 10 C	Laybrooke Magna Claybrooke Parva Claybrooke Parva Claybrooke Parva Claybrooke Parva Cotesbach Cranoe Cranoe Claybrook Claybroo	12,368 5,721 0 4,028 0 3,130 16,973 10,759 0 369,000 14,881 0 5,000 48,890	262.2 88.1 24.6 106.5 18.0 82.8 318.3 201.1 48.1 1,916.3 240.8	47.17 64.94 0.00 37.82 0.00 37.80 53.32 53.50 0.00
5,554 C 0 C 3,911 C 0 C 3,911 C 0 C 3,980 D 16,165 D 10,225 E 0 E 192,690 F 11,036 F 0 F 5,000 F 6,000 G 46,750 G 0 G 39,500 G 12,849 G 255,000 G 39,500 H 500 H 500 H 6,233 III 6,241 H 74,500 H 6,233 III 6,238 KI 90,212 KI 16,258 KI 0	Claybrooke Parva Claybrooke Parva Claybrooke Parva Claybrooke Parva Claybrooke Claybrook	5,721 0 4,028 0 3,130 16,973 10,759 0 369,000 14,881 0 5,000 0 48,890	88.1 24.6 106.5 18.0 82.8 318.3 201.1 48.1 1,916.3 240.8	64.94 0.00 37.82 0.00 37.80 53.32 53.50 0.00
3,911 C 3,911 C 3,911 C 3,911 C 3,980 D 16,165 D 10,225 E 0 E 192,690 FI 11,036 FI 5,000 FI 5,000 FI 6,46,750 G 39,500 G 39,500 G 12,849 G 255,000 G 30,500 H 500 H 6,233 III 6,241 H 74,500 H 6,233 III 170,577 K 90,212 K 170,577 K 90,212 K 16,258 KI 0 K 10 L 15,139 L 15,139 L 15,139 L 15,139 L 10	cold Newton cotesbach cranoe brayton control Bassett ast Langton ast Norton leckney oxton risby rolesworth could by colloston control	0 4,028 0 3,130 16,973 10,759 0 369,000 14,881 0 5,000 0 48,890	24.6 106.5 18.0 82.8 318.3 201.1 48.1 1,916.3 240.8	0.00 37.82 0.00 37.80 53.32 53.50
3,911 C	cranoe brayton brayton brayton brayton bast Langton ast Norton leckney boxton risby rolesworth caulby filmorton blooston boadby breat Bowden breat Easton	4,028 0 3,130 16,973 10,759 0 369,000 14,881 0 5,000 0 48,890	106.5 18.0 82.8 318.3 201.1 48.1 1,916.3 240.8	37.82 0.00 37.80 53.32 53.50 0.00
3,080 D 16,165 D 10,225 E:	rayton runton Bassett ast Langton ast Norton leckney oxton risby rolesworth saulby silmorton looston oadby freat Bowden freat Baston	3,130 16,973 10,759 0 369,000 14,881 0 5,000 0 48,890	82.8 318.3 201.1 48.1 1,916.3 240.8	37.80 53.32 53.50 0.00
16,165 D 10,225 Ex 0 0 Ex 192,690 FI 11,036 FO 0 FI 11,036 FO 0 FI 0 G 46,750 G 39,500 G 39,500 G 12,849 G 255,000 G 30,500 H 43,647 H 16,241 H 74,500 H 6,233 III 4,720 K 170,577 K 90,212 K 16,258 K 0 K 0 K 0 K 0 C 15,139 L 2,000 L 0 C 0 C 0 C 0 C 0 C 0 C 0 C 0 C 0 C 0 C	ounton Bassett ast Langton ast Norton leckney oxton risby rolesworth aulby filmorton looston foradby freat Bowden freat Easton	16,973 10,759 0 369,000 14,881 0 5,000 0 48,890	318.3 201.1 48.1 1,916.3 240.8	53.32 53.50 0.00
10,225 Ea	ast Langton ast Norton leckney oxton risby rolesworth saulby sillmorton looston oadby freat Bowden freat Baston	10,759 0 369,000 14,881 0 5,000 48,890	201.1 48.1 1,916.3 240.8	53.50 0.00
30,500 H 500 G 30,500 H 500 G 30,500 H 500	ast Norton leckney oxton risby rolesworth faulby filmorton foodby freat Bowden freat Easton	0 369,000 14,881 0 5,000 0 48,890	48.1 1,916.3 240.8	0.00
11,036 F,	oxton risby rolesworth raulby filmorton flooston roadby freat Bowden freat Easton	14,881 0 5,000 0 48,890	240.8	102 56
30,500 H 30,500 H 30,500 G 39,500 G 39,500 G 39,500 H 500 H 6,233 III 6,241 H 74,500 H 6,233 III 6,238 III 6,258 III 16,258 III	risby rolesworth saulby silmorton slooston oadby sreat Bowden sreat Asston	0 5,000 0 48,890		
5,000 Fi 0 G 46,750 G 46,750 G 500 G 500 G 39,500 G 255,000 G 30,500 H 500 H 43,647 H 16,241 H 74,500 H 6,233 III 4,720 K 170,577 K 90,212 K 16,258 K 0 K 0 K 0 K 0 L 15,139 L 2,000 L 0 L 21,860 L	rolesworth Faulby Silmorton Flooston Floodby Freat Bowden Freat Easton	5,000 0 48,890	13.8	61.80
30,500 G 39,500 G 39,500 G 12,849 G 255,000 G 30,500 H 30,500 H 43,647 H 16,241 H 74,500 H 6,233 III 4,720 K 170,577 K 90,212 K 16,258 K 0 K 0 K 10 L 15,139 L 2,000 L 10 L 21,860 L 21,860 L	Gaulby Gaulby Glooston Gooadby Great Bowden Great Easton	0 48,890	136.2	0.00 36.71
39,500 G 39,500 G 12,849 G 255,000 G 30,500 H 500 H 43,647 H 16,241 H 74,500 H 6,233 III 4,720 K 170,577 K 90,212 K 16,258 K 0 K 0 K 0 K 0 L 21,860 L 21,860 L	clooston coadby creat Bowden creat Easton		78.5	0.00
500 G 39,500 G 12,849 G 255,000 G 0 G 30,500 H 500 H 43,647 H 16,241 H 74,500 H 6,233 III 4,720 K 170,577 K 90,212 K 16,258 K 0 K 0 K 1 15,139 L 2,000 L 0 L 21,860 L	oadby Freat Bowden Freat Easton		620.7	78.77
39,500 G 12,849 G 255,000 G 30,500 H 500 H 500 H 6,231 III 74,500 H 6,233 III 4,720 K 170,577 K 90,212 K 16,258 K 0 K 15,139 L 2,000 L 0 L 21,860 L	Freat Bowden Freat Easton	0 500	38.2	0.00
12,849 G 255,000 G 0 G 30,500 H 500 H 43,647 H 74,500 H 6,233 III 4,720 K 170,577 K 90,212 K 16,258 K 0 K 0 K 0 L 15,139 L 2,000 L 0 L 21,860 L 21,860 L	reat Easton	41,400	48.2 659.1	10.37 62.81
30,500 H 30,500 H 43,647 H 16,241 H 74,500 H 6,233 III 4,720 K 170,577 K 90,212 K 16,258 K 0 K 0 K 15,139 L 2,000 L 0 L 21,860 L	root Clan	12,849	343.6	134.38
30,500 H 500 H 43,647 H 16,241 H 74,500 H 6,233 H 4,720 K 170,577 K 90,212 K 16,258 K 0 K 0 L 15,139 L 2,000 L 21,860 L 21,860 L		262,650	1,954.5	14.43
500 H 43,647 H 16,241 H 74,500 H 6,233 III 4,720 K 170,577 K 90,212 K 16,258 K 0 K 0 K 0 L 15,139 L 2,000 L 0 L 21,860 L	umley Iallaton	1,000 32,000	69.3 294.0	37.40 108.84
43,647 H 16,241 H 74,500 H 6,233 III 4,720 K 170,577 K 90,212 K 16,258 K 0 K 0 K 15,139 L 2,000 L 0 L 21,860 L	Torninghold	32,000 500	<u>294.0</u> 50.4	9.92
74,500 H 6,233 III 4,720 K 170,577 K 90,212 K 16,258 K 0 K 0 K 0 L 2,000 L 21,860 L 21,860 L	loughton on the Hill	45,829	764.1	59.98
6,233 III 4,720 K 170,577 K 90,212 K 16,258 K 0 K 0 K 0 L 15,139 L 2,000 L 0 L 21,860 L 21,860 L	lungarton	17,875	138.0	129.53
4,720 Kr 170,577 Kr 90,212 Kr 16,258 Kr 0 Kr 0 La 0 La 15,139 La 2,000 Li 0 La 21,860 La	lusbands Bosworth Iston on the Hill	77,500 4,637	563.1 88.6	137.63 52.34
170,577 Ki 90,212 Ki 16,258 Ki 0 Ki 0 Ki 0 Li 15,139 Li 2,000 Li 0 Lc 21,860 Li	eyham	4,950	67.7	73.12
16,258 KI 0 KI 0 KI 0 L2 0 L2 15,139 L2 2,000 L1 0 L2 21,860 L1	ibworth Beauchamp	210,865	1,861.3	113.29
0 Ki 0 Ki 0 Li 15,139 Li 2,000 Li 0 Li 21,860 Li	ibworth Harcourt	133,037	1,005.4	132.32
0 Ki 0 L2 15,139 L6 2,000 Li 0 LC 21,860 L0	imcote and Walton ing's Norton	18,442	293.0	62.94
0 L2 0 L2 15,139 L6 2,000 L1 0 L0 21,860 L1	naptoft	0	33.5 36.6	0.00
15,139 Le 2,000 Li 0 Lc 21,860 Lu	aughton	0	46.9	0.00
2,000 Li 0 Lc 0 Lc 21,860 Lc	aunde	0	12.8	0.00
0 Lc 0 Lc 21,860 Lc	eire ittle Stretton	16,975	281.3 57.3	60.34 34.90
0 Lo 21,860 Lo	oddington	2,000	33.2	0.00
21,000	owesby	0	38.9	0.00
465.686 ILI	ubenham	22,200	464.2	47.82
	utterworth 1arefield	503,439	3,863.7	130.30 0.00
	ledbourne	0 16,618	10.7 245.6	67.66
28 879 M	listerton with Walcote	29,700	201.7	147.25
8,000 M	lowsley	8.000	131.0	61.07
	levill Holt Torth Kilworth	1,050	26.2	40.08
	loseley	26,489 0	388.4 13.8	68.20 0.00
0 0	wston and Newbold	0	62.1	0.00
	eatling Magna	3,198	107.1	29.86
	eatling Parva olleston	0	93.1	0.00
	addington	0 2,550	36.3 105.6	0.00 24.15
119.528 Sc	craptoft	128,170	1,111.0	115.36
	hangton	0	75.6	0.00
	hawell hearsby	2,440	93.5 114.6	26.10 159.35
	keffington	18,262 4,800	114.6 114.5	159.35 41.92
0 SI	lawston	0	76.1	0.00
9,080 Si	meeton Westerby	9,900	172.3	57.46
	outh Kilworth tockerston	21,075	248.6	84.77
	tonton Wyville	0	20.2 16.1	0.00
11,311 St	toughton	12,121	169.8	71.38
22,545 S\	winford	23,985	303.9	78.92
	heddingworth horpe Langton	4,170	104.2	40.02
	hurnby and Bushby	91,048	112.9 1,642.0	0.00 55.45
17,000 Ti	ilton	18,700	286.2	65.34
13,990 Tu		15,400	187.5	82.13
	ugby and Keythorpe	11,079	112.0	98.92
	ur Langton	22,945 0	484.2 20.6	47.39 0.00
0 W	ur Langton Illesthorpe	0	54.1	0.00
0 W	ur Langton Illesthorpe Velham Vest Langton	0	1.7	0.00
	ur Langton Illesthorpe Velham Vest Langton Vestrill and Starmore		150.6	72.10
	ur Langton Illesthorpe Velham Vest Langton Vestrill and Starmore Villoughby Waterleys	10,858		0.00
2,531,873	ur Langton Illesthorpe Velham Vest Langton Vestrill and Starmore		122.7 12.0	0.00

Flood defence

The Environment Agency is a levying body for its Flood and Coastal Erosion Risk Management functions under the Flood and Water Management Act 2010 and the Environment Agency (Levies) (England and Wales) Regulations 2011.

The Environment Agency has powers in respect of flood and coastal erosion risk management of main river and along tidal and sea defences in the area of the Trent Regional Flood and Coastal Committee (2369km), Anglian Northern Regional Flood and Coastal Committee (2292km) and Severn and Wye Regional Flood and Coastal Committee (2486km).

Money is spent on the construction of new flood defence schemes, the maintenance of the river system and existing flood defences together with the operation of a flood warning system and management of the risk of coastal erosion.

Leicestershire County Council pays flood defence levies to Trent, Anglian Northern and Severn & Wye Regional Flood and Coastal Committees (RFCC) of the Environment Agency

County Council Flood Defence Levy	2024/2025 £000	2025/2026 £000
Anglian Northern	52	54
Severn & Wye	7	8
Trent	269	273
Total	328	335

Regional Flood and Coastal Committees

The majority of funding for flood defence comes directly from the Department for the Environment, Food and Rural Affairs (Defra). However, under the new Partnership Funding rule not all schemes will attract full central funding. To provide local funding for local priorities and contributions for partnership funding the Regional Flood and Coastal Committees recommend through the Environment Agency a local levy.

The financial details are:

	Trent		Anglian Northern		Severn and Wye	
	2024/2025 £000	2025/2026 £000	2024/2025 £000	2025/2026 £000	2024/2025 £000	2025/2026 £000
Gross expenditure	£67,518	£99,241	£75,133	£98,367	£34,573	£32,588
Levies raised from councils	£2,313	£2,360	£1,829	£1,884	£1,270	£1,296
Total council tax base	1,930	1,959	629	639	1029	1049

A change in the gross budgeted expenditure between years reflects the programme of works for both capital and revenue needed by the Regional Flood and Coastal Committee to which you contribute.

Levies Raised	Trent	Anglian Northern	Severn and Wye
2024/2025	£2,313,472	£1,828,672	£1,270,332
Increased %	2.0%	3.0%	2.0%
2025/2026	£2,359,742	£1,883,533	£1,295,738

Sign up for the latest news at:

www.harborough.gov.uk/harborough-news

Contact us



www.harborough.gov.uk



customer.services@harborough.gov.uk



@harboroughdc



Call us on 01858 828282



Harborough District Council
The Symington Building
Adam & Eve Street
Market Harborough
Leicestershire LE16 7AG